

prepared:		
	M. Huber	Date
approved:		
	B. Wessel	Date
released:		
	A. Roth	Date

© **Restriction of Disclosure**: All rights reserved. No part of this document may be reproduced, in any form or by any means, without permission in written form by the TanDEM-X GS Project Manager of the German Aerospace Center (DLR)



#### **DOCUMENT PREPARATION**

The document on hand was prepared with contributions from the personnel listed below:

#### Name (surname, name) Organizational Unit

#### German Remote Sensing Data Center (DLR-DFD)

Huber, MartinDFD- Land Surface DynamicsRoth, AchimDFD- Land Surface DynamicsWessel, BirgitDFD- Land Surface Dynamics



## DOCUMENT CHANGE CONTROL

This document is under configuration control. Latest changes to the document are listed first.

Issue	Date	Chapter	Changes
1.0	14.01.2020	all	Initial version

<u>Note</u>: Verify that this is the correct revision before use. Check the document server for the latest version. Hardcopies of distributed documents are not updated automatically.



## TABLE OF CONTENTS

DRAFT	Fehler! Textmarke nicht definier	t.
1 Introduction		5
2 References		6
3 Abbreviations		7
4 TanDEM-X PolarDEM 90 Pr	oducts	8
4.1 TanDEM-X PolarDEM 90 (	of Antarctica	8
4.2 TanDEM-X PolarDEM 90 (	of the Arctic1	1
4.2.1 Greenland (to be releas	ed)1	1
4.2.2 Iceland (to be released).		3
4.3 Time Tagged TanDEM-X	PolarDEM 901	5
4.3.1 Greenland (to be releas	ed)1	5



## 1 Introduction

This document describes the specifications and format of the TanDEM-X Polar DEM. The base for this product is the global TanDEM-X DEM provided by the TanDEM-X mission as described in the TanDEM-X DEM Specification document [1]. The latter represents an unedited surface model that still contains noisy, random or void DEM values and a compilation of several acquisition campaigns performed at different times. Usually, the consideration of such multiple acquisitions increases the accuracy of the resulting DEM. For polar regions the state for a single year might be of interest, too.

The TanDEM-X Polar DEM is framework for the provision of derivatives of the global DEM of the TanDEM-X mission for polar regions. These derivatives include edited DEM products, single year coverages and penetration bias corrected DEMs. The TanDEM-X Polar DEM was generated by the German Remote Sensing Data Center at the German Aerospace Center (DLR) within the activities of the TanDEM-X mission.



# 2 References

	Document ID	Document Title	Issue
[1]	TD-GS-PS-0021	"TanDEM-X Ground Segment – DEM Products Specification Document", EOC, DLR, Oberpfaffenhofen, Germany, Public Document TD-GS-PS- 0021, Issue 3.1, 2016. [Online]. Available: <u>https://tandemx-science.dlr.de/</u>	lssue 3.1, 2016
[2]	Wessel et al., 2020	Wessel, B., Huber, M., Wohlfart, C., Bertram, A, Marschalk, U., Abdullahi, S., Georg, I.,, Roth, A.: TanDEM-X Polar DEM 90: Generation and Error Characterization of a filled and edited DEM of Antarctica. To be published	2020
[3]	Huber et al., 2015	Huber, M., Wessel, B., Wendleder, A., Hoffmann, J., Roth, A.: A Framework for an Automatical Editing of TanDEM-X Digital Elevation Models. Proceedings of IGARSS 2015, 26-31 July 2015, Milan, Italy, pp. 3826-3829, DOI: <u>10.1109/IGARSS.2015.7326658</u> , 2015.	2015
[4]	Gruber et al., 2016	Gruber, Astrid und Wessel, Birgit und Martone, Michele und Roth, Achim (2016) The TanDEM-X DEM mosaicking: Fusion of multiple acquisitions using InSAR quality parameters.IEEE Journal of Selected Topics in Applied Earth Observations and Remote Sensing, 9 (3), Seiten 1047-1057.IEEE - Institute of Electrical and Electronics Engineers.DOI: 10.1109/JSTARS.2015.2421879ISSN 1939-1404	2016
[5]	Abdulahi et al., 2019	Abdullahi, Sahra und Wessel, Birgit und Huber, Martin und Wendleder, Anna und Roth, Achim und Kuenzer, Claudia (2019) Estimating penetration-related X-band InSAR elevation bias - A study over the Greenland ice sheet.Remote Sensing, 11 (24), Seiten 1- 19.Multidisciplinary Digital Publishing Institute (MDPI).DOI: 10.3390/rs11242903ISSN 2072-4292	2019
[6]	TDM90	https://geoservice.dlr.de/web/dataguide/tdm90/	accessed on 30.03.2020
[7]	Wessel et al., 2016	Wessel, B., Bertram, A., Gruber, A., Bemm, S., and Dech, S.: A new high- resolution elevation model of Greenland derived from TanDEM-X, ISPRS Ann. Photogramm. Remote Sens. Spatial Inf. Sci., III-7, 9–16, https://doi.org/10.5194/isprs-annals-III-7-9-2016, 2016.	2016
[8]	Wohlfart et al., 2018	C. Wohlfart <i>et al.</i> , "Tandem-X DEM Derived Elevation Changes of the Greenland Ice Sheet," <i>IGARSS 2018 - 2018 IEEE International Geoscience and Remote Sensing Symposium</i> , Valencia, 2018, pp. 8511-8514.	2018



# 3 Abbreviations

Abbreviation	Meaning
DEM	Digital elevation model
DFD	German Remote Sensing Data Center
DLR	German Aerospace Center
EOC	Earth Observation Center
EPSG	European Petroleum Survey Group Geodesy
IEEE	Insitute of Electrical and Electronics Engineers
SAR	Synthetic aperture radar
TanDEM-X	TerraSAR-X add-on for Digital Elevation Measurements
UPS	Universal Polar Stereographic
WGS84	World Geodetic System 1984



## 4 TanDEM-X PolarDEM 90 Products

The TanDEM-X PolarDEM 90 products are mainly based on the global TanDEM-X DEM. The goal was to produce a gap-free version with edited water bodies for the direct use in scientific applications. To further ease the application the TanDEM-X PolarDEM 90 has a 90 m spacing in UPS projection.

The production steps comprised the following steps

- Gaps in the global TanDEM-X DEM are filled using additional TanDEM-X acquisitions where possible.
- The editing process comprises a smoothing of noisy areas, the removal of voids and a replacement of frozen and partially open sea-ice areas with geoidal heights. A semi-automatic approach for coastline delineation was developed and applied to identify the water areas and assign homogeneous height values.
- The editing and gap filling was applied to the TanDEM-X DEM products in their original spacing in geographic coordinates. The TanDEM-X PolarDEM is finally transformed into a cartographic system (UPS) with a homogeneous metric spacing in northing and easting. At the same time the resolution is reduced to 90 meters.

More details of the product generation, validation and quality measures are provided in [2]. [3] describes the editing strategy.

### 4.1 TanDEM-X PolarDEM 90 of Antarctica

The TanDEM-X PolarDEM 90 of Antarctica comprises a DEM wherein all land masses below 60° South latitude are covered.

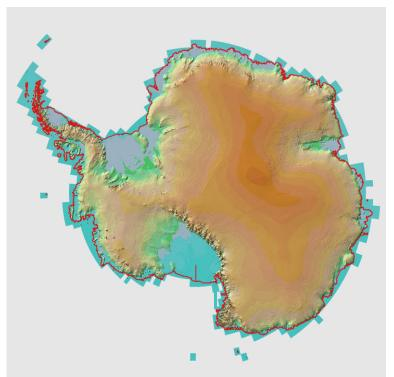


Fig. 1: Color shaded version of TanDEM-X PolarDEM 90 of Antarctica with overlayed coastline (red)



#### **Product overview and format**

The TanDEM-X PolarDEM 90 of Antarctica product comprises one layer of information:

• DEM raster layer

The product is provided in GeoTIFF format as compressed ZIP files.

#### File naming convention

The prefix string in the file base name has the general form:  $TDM_PolarDEM_90_Antarctica_part<n> with n = 1,2,3,4 The attribution of the part numbering can be seen in Figure 2.$ 

#### **Product extent**

All land masses below 60° South latitude are covered.

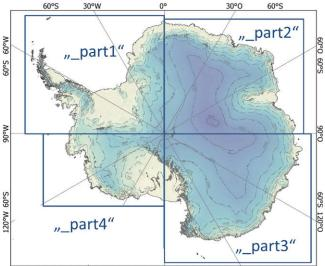


Fig. 2: TanDEM-X PolarDEM 90 of Antarctica is provided in four parts

#### **Further information files**

Further information like amplitude or height error raster layers, acquisition information are not included here. If needed they can be extracted from the TDM90 product.



FanDEM-X PolarDEM 90 Antarctica	
Parameter	Value
Projection	Universal Polar Stereographic (UPS) South
EPSG	32761
Datum	WGS84-G1150
Height reference	ellipsoidal heights
Coverage	all land masses below 60° South in 4 tiles
DEM dataset size	~ 14 GB
Latitude of origin	-90°
Longitude of origin	0°
Grid spacing	90 m
DEM unit	meters
Acquisition dates	April 2013 to Oct. 2014 (for gap filling July 2016 to September 2017)
Coordinate convention	Northing / Easting
Data format	little-endian IEEE 4-byte floating point format
No data value	-32767.0
License	User Licence for the Utilization of the TanDEM-X-PolarDEM-90 Data Products for Scientific Use
Available for download	https://geoservice.dlr.de/web/



### 4.2 TanDEM-X PolarDEM 90 of the Arctic

#### 4.2.1 Greenland (to be released)

The TanDEM-X PolarDEM 90 of Greenland (Fig. 3) comprises the edited and gap-filled TanDEM-X DEM in a 90 m spacing in northing and easting and is provided in UPS North projection. More details of the product generation, validation and quality measures are provided in [7]. [3] describes the editing strategy.

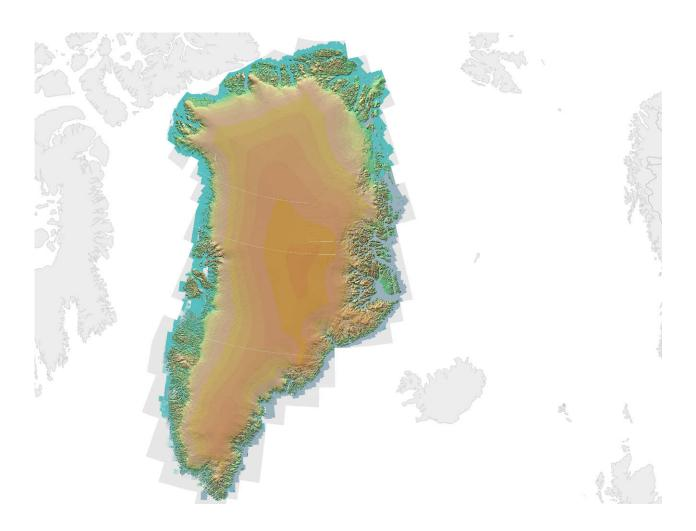


Fig. 3: Color shaded version of TanDEM-X PolarDEM 90 of Greenland



anDEM-X PolarDEM 90 Greenland		
Parameter	Value	
Projection	Universal Polar Stereographic (UPS) North	
EPSG	32661	
Datum	WGS84-G1150	
Height reference	ellipsoidal heights	
Coverage	59° to 84° North	
	21° to 73° West in one tile	
DEM dataset size	~ 3 GB	
Latitude of origin	90°	
Longitude of origin	0°	
Grid spacing	90 m	
DEM unit	meters	
Period of Acquisition	to be added	
Coordinate convention	Northing / Easting	
Data format	little-endian IEEE 4-byte floating point format	
No data value	-32767	
License	User Licence for the Utilization of the TanDEM-X-PolarDEM-90 Data Products for Scientific Use	
Available for download	https://geoservice.dlr.de/web/	



#### 4.2.2 Iceland (to be released)

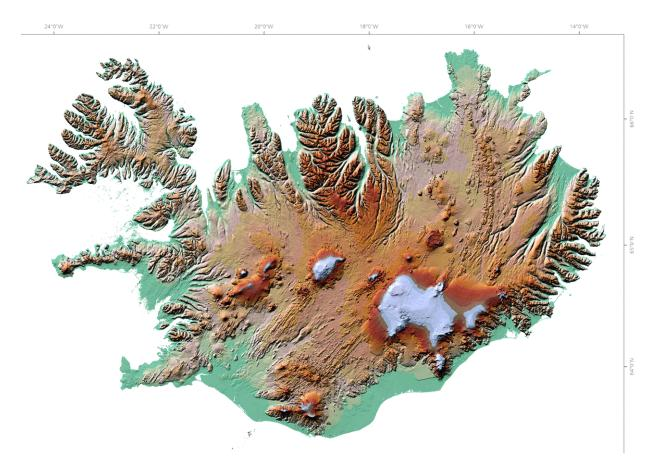


Fig. 4: Color shaded version of TanDEM-X PolarDEM 90 of Iceland

The TanDEM-X PolarDEM 90 of Iceland (Fig. 4) has a 90 m spacing in northing and easting and is provided in UPS projection. More details of the product generation, validation and quality measures are provided in [I4]. [3] describes the editing strategy.



TanDEM-X PolarDEM 90 Iceland	
Parameter	Value
Projection	Universal Polar Stereographic (UPS)
EPSG	32661
Datum	WGS84-G1150
Height reference	ellipsoidal heights
Coverage	63° to 67° North
	13° to 25° West in one tile
DEM dataset size	~ 0.25 GB
Latitude of origin	-90°
Longitude of origin	0°
Grid spacing	90 m
DEM unit	meters
Period of Acquisition	to be added
Coordinate convention	Northing / Easting
Data format	little-endian IEEE 4-byte floating point format
No data value	-32767
License	User Licence for the Utilization of the TanDEM-X-PolarDEM-90 Data Products for Scientific Use
Available for download	https://geoservice.dlr.de/web/



## 4.3 Time Tagged TanDEM-X PolarDEM 90

The global DEM of the TanDEM-X mission is a compilation of several acquisition campaigns performed at different years and with different imaging conditions [4]. Usually, the consideration of such multiple acquisitions increases the accuracy of the resulting DEM. An average height resulting from different acquisitions describes well the shape of a glacier or an ice shield but does not reflect the real situation of any of the single acquisition dates. The use of such a DEM e.g. for ice mass balances is limited.

Moreover, SAR signals are usually not reflected directly on the surface of a glacier. They penetrate into the snow and ice surface which leads to a bias in the measured height. The penetration depth is dependent on the radar frequency, the imaging conditions like incidence angle and interferometric baseline length, and the physical and dielectric characteristics of the snow and ice layer [5].

#### 4.3.1 Greenland (to be released)

Greenland was mapped in several years during the winter season. The purpose of the time-tagged TanDEM-X PolarDEM 90 of Greenland (Fig. 4) is to provide the state for a single winter season to broaden the applicability of the elevation models. The calibration and mosaicking is performed in the original product spacing in geographic coordinates. The Time Tagged TanDEM-X PolarDEM is finally transformed into a cartographic system (UPS) with a homogeneous metric spacing of 90 meters in northing and easting. An editing process is not applied. More details of the product generation, validation and quality measures are provided in [18].

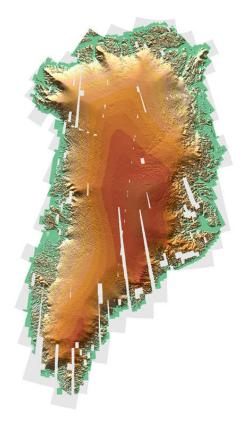


Fig. 4: Color shaded version of time-tagged TanDEM-X PolarDEM 90 of Greenland (coverage 2010/2011)



Parameter	Value
Projection	Polar Stereographic (UPS)
EPSG	32661
Datum	WGS84-G1150
Height reference	ellipsoidal heights
Coverage	59° to 84° North
	21° to 73° West in one tile
DEM dataset size	~ 3 GB
Latitude of origin	90°
Longitude of origin	0°
Grid spacing	90 m
DEM unit	meters
Acquisition dates	
Winter 2015 / 2016	October 2015 to February 2016
Winter 2016 / 2017	November 2016 to May 2017
Coordinate convention	Northing / Easting
Data format	little-endian IEEE 4-byte floating point format
No data value	-32767
License	User Licence for the Utilization of the TanDEM-X-PolarDEM-90 Dar Products for Scientific Use
Available for download	https://geoservice.dlr.de/web/